Part A: Information relating to the applicant and land to which the application relates (All applicants must complete this part) 1. Name of appropriate authority to which the application is addressed						
						Staffordshire County Council
2. Nam	e and	full address (including postcode) of applicant				
3. Stat	us of a	pplicant (tick relevant box or boxes):				
l am	(a)	the owner of the property/land(s) described in paragraph 4				
	(b)	making this application and the statements/declarations it contains on behalf of				
who is	the owr	ner of the property/land(s) described in paragraph 4 and in my capacity as				
4. Inse		cription of the property/land(s) to which the application relates including full address and				
		Survey six-figure grid reference(s) of a point within the area of land(s) to which the elates (if known) e.g. SJ955 185 or SJ955185				

Owners:

If you have ticked box (a) and wish to deposit the Statement and Map **only** under Section 31(6) please fill in the rest of this section, then Parts B(i), E and F as appropriate. Note that the Declaration must be deposited within 20 years of the date the Statement and Map were received by Staffordshire County Council.

If you have ticked box (a) and wish to deposit the Statement and Map **and** make the Declaration under Section 31(6), please fill in the rest of this section, then Parts B(i), C(i), E and F as appropriate.

If you have ticked box (a) and wish **only** to make the Declaration as you have previously deposited your Statement and Map, please fill in the rest of this section, then Parts C(i), E and F as appropriate.

If you have ticked box (a) and wish to make a statement under Section 15A(1), please fill in the rest of this section, then D(i), E and F as appropriate.

Authorised Representative:

If you have ticked box (b), and wish to deposit the Statement **and** Map only under Section 31(6), please fill in the rest of this section, then Parts B(ii), E and F as appropriate. Note that the Declaration must be deposited within 20 years of the date the Statement and Map were received by Staffordshire County Council.

If you have ticked box (b), and wish to deposit the Statement and Map **and** make the Declaration, please fill in the rest of this section, then Parts B(ii), C(ii), E and F as appropriate.

If you have ticked box (b) and wish **only** to make the Declaration as you have previously deposited your Statement and Map, please fill in the rest of this section, then Parts C(ii), E and F as appropriate.

If you have ticked box (b) and wish to make a Statement under Section 15A(1), please fill in the rest of this section, then D(ii), E and F as appropriate.

Part F must be completed in all instances

6.	This deposit comprises the following statement(s) and/or declarations
	Part B
	Part C
	Part D

Part B(i): Statement under Section 31(6) of the Highways Act 1980 (Owner to complete)

1. I, am the owner of the property/land described, in paragraph 4 ofPart A of this form and shown on the map accompanying this statement.

Ways shown on that map are byways open to all traffic;

Ways shown on that map are restricted byways

Ways shown on that map are public bridleways;

Ways shown on that map are public footpaths;

Please type 'none' where no right of way of that type exists.

No (other) ways over the land shown on the accompanying map have been dedicated as highways.

Part C(i): Declaration under Section 31(6) of the Highways Act 1980 (Owner to Complete)

1 . I,		am the owner of the property/land described in paragraph 4 of			
Part A of this form and sho	wn	on the map accompanying this declaration or lodged with			
Staffordshire County Council on					
2. On the	day of	I,			
or my predecessor in title:		deposited with Staffordshire County Council, being			
the appropriate authority, a statement accompanied by a map showing my property in which stated that:					
the ways shown		on that map (and on the map accompanying this declaration) had been dedicated as byways open to all traffic;			
the ways shown		on that map (and on the map accompanying this declaration) had been dedicated as restricted byways;			
the ways shown		on that map (and on the map accompanying this declaration) had been dedicated as public bridleways;			
the ways shown		on that map (and on the map accompanying this declaration) had been dedicated as public footpaths;			
No (other) ways had been	dedicated as high	nways over my property			
Please type 'none' where no right of way of that type exists.					
3. On the	day of	l,			
or my predecessor in title		deposited with Staffordshire County Council,			
being the appropriate author	ority, a declaration	n dated stating that no additional ways (other			
than those marked in the ap	ppropriate colour	on the map accompanying this declaration) have been dedicated as			
byways open to all traffic/ restricted byways/ bridleways / public footpaths since the deposit of the statement referred to in paragraph 2 above.					
4. No additional ways have been dedicated over the land coloured on the map accompant this declaration (or referenced in paragraph 1 above) since the statement dated referred to in paragraph 3 above) other than those byways open to all traffic/ restricted byways/ public bridleways/ footpaths					
marked in the appropriate of	colour on the map	accompanying this declaration, and, at the present time, I,			
		have no intention of dedicating any more public rights of way over my			
property.					

Part D(i): Statement under Section 15A(1) of the Commons Act 2006 (Owner to complete)

I, am the owner of the land described in paragraph 4 Part A of this form and shown on the map accompanying this statement deposited with Staffordshire County Council on

I, wish to bring to an end any period during which persons may have indulged as of right in lawful sports and pastimes on the whole or any part of the land shown on the accompanying map/map referenced above.

Part B(ii): Statement under Section 31(6) of the Highways Act 1980 (Authorised Representative to complete)

is the owner of the property/land described in paragraph 4 of this

form and shown on the map accompanying this statement.

Ways shown on the accompanying map are byways open to all traffic

Ways shown on the accompanying map are restricted byways

Ways shown on the accompanying map are public bridleways

Ways shown on the accompanying map are public footpaths

Please type 'none' where no right of way of that type exists.

No (other) ways over the land shown

on the accompanying map have been dedicated

as highways.

Part C(ii): Declaration under Section 31(6) of the Highways Act 1980 (Authorised Representative to complete)

is the owner of the property/land described in paragraph 4 of 1. Part A of this form and shown on the map accompanying this declaration or lodged with Staffordshire County Council on day of 2. On the deposited with Staffordshire County or their predecessor in title Council, being the appropriate authority, a statement accompanied by a map showing 's property in which stated that: on that map (and on the map accompanying this declaration) has the ways shown been dedicated as byways open to all traffic; on that map (and on the map accompanying this declaration) has been the ways shown dedicated as restricted byways; on that map (and on the map acccompanying this declaration) has the ways shown been dedicated as public bridleways on that map (and on the map accompanying this declaration) has the ways shown been dedicated as public footpaths; no other ways had been dedicated as highways over 's property Please type 'none' where no right of way of that type exists. 3. On the day of or their predecessor in title, deposited with Staffordshire County Council, being the approriate authority, a declaration dated stating that no additional ways (other than those marked in the appropriate colour on the map accompanying that declaration) had been dedicated as byways open to all traffic / restricted byways / bridleways / footpaths, since the deposit of the statement referred to in paragraph 2 above. **4**. No additional ways have been dedicated over the land coloured on the map accompanying this declaration (or referenced in paragraph 1 above) since the state statement dated

other than those byways open to all traffic / restricted byways / bridleways / footpaths marked in the appropriate

colour on the map accompanying this declaration, and, at the present time, has no intention of dedicating any more public rights of way over the property.

referred to in paragraph 2 above (or since the declaration referred to in paragraph 3 above)

Part D(ii): Statement under Section 15A(1) of the Commons Act 2006 (Authorised Representative to complete)

and shown
County Council on

is the owner of the land described in paragraph 4 of Part A of this form on the map accompanying this statement deposited with Staffordshire

wishes to bring to an end any period during which persons may have indulged as of right in lawful sports and pastimes on the whole or any part of the land shown on the accompanying map/map referenced above.

Part E: Additional Information relevant to the application

Part F: Statement of Truth (All applicants must complete this part)

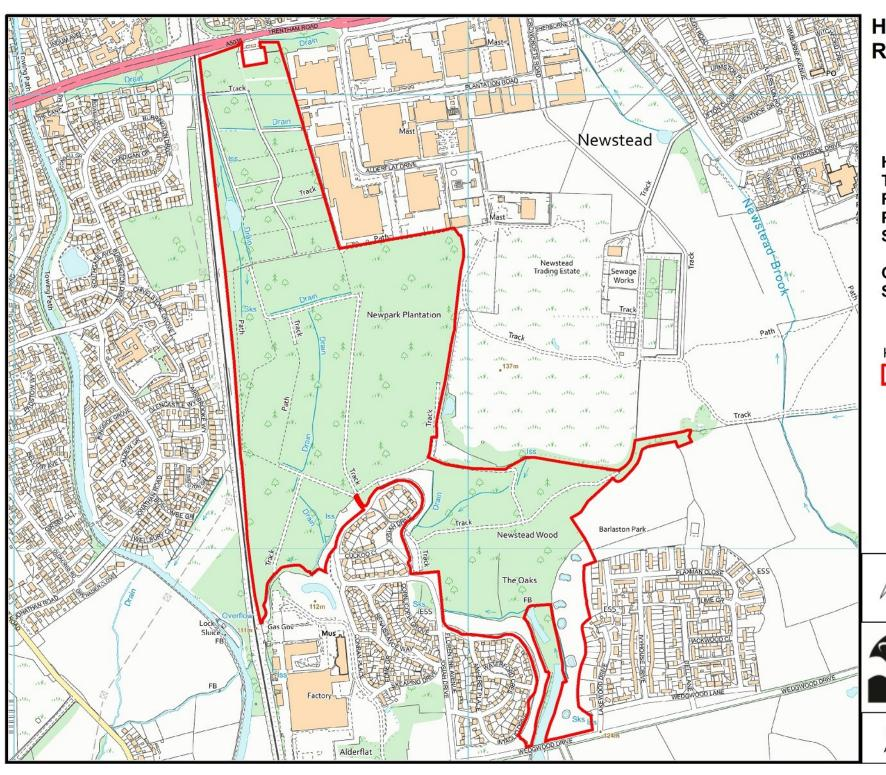
Landowner Statements and Declarations, Spatial Information Team,

Staffordshire County Council, Staffordshire Place 1,

Tipping Street, Stafford. ST16 2DH

Warning: If you dishonestly enter information or make a statement that you know is, or might be, untrue or misleading, and intend by doing so to make a gain for yourself or another person, or to cause loss or the risk of loss to another person, you may commit the offence of fraud under Section 1 of the Fraud Act 2006, the maximum penalty for which is 10 years imprisonment or an unlimited fine, or both.

I believe that the facts and matters contained in this form are true Signature of the person/s making the statement of truth (An electronic signature is acceptable) Print your full name: Date: Please ensure you keep a copy of the completed form. *Please note*: When you click the 'submit form' button below, it will open your email. Please also attach a scanned copy of your map with your form. Alternatively, please print off the completed form, sign and return with your map and payment to:

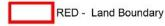


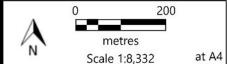
Hem Heath Nature Reserve

Hem Heath Woods, Trentham/Longton Road A5035, Postcode (nearest) : ST4 8UJ

Grid Reference SJ887404

Key







Reproduced from Ordnance Survey Mapping with the permission of Her Majesty's Stationery Office, © Crown copyright 2023 Staffordshire Wildlife Trust. Licence No. 100018777/SWT28504.

Aerial photography copyright GeoPerspectives. All other material copyright SWT.