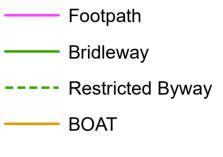






Stafford to Newport Greenway 8





Land holding boundary



© Crown Copyright and database rights 2019. Ordnance Survey 100019422. Use of this data is subject to the terms and conditions shown at www.staffordshire.gov.uk/maps.

Produced by Rural County,
Staffordshire County Council. June 2019.